

Space-Based Maritime Domain Intelligence Solutions

Unique "Always On" Monitoring of:



L-Band Sat Phones and Datalinks



S/X-Band Vessel Radars



Automatic Identification System (AIS)



GNSS/GPS Spoofing





The Ambertm constellation of CubeSats detects radio-frequency (RF) signals and converts them to actionable information

The AMBER™ Constellation of CubeSats is a Space-Based Maritime Domain Awareness (MDA) Data-as-a-Service (DaaS).

AMBER™ will be able to locate and track vessels worldwide by picking up their RF emissions using the L-Band Sat Phone detection sensor package derived from Horizon Technologies' existing SIGINT systems combined with X and S-Band sensors and an Automatic Identification System (AIS) receiver to detect,geolocate, demodulate, and correlate these signals against the presence of AIS beacons.



- AIS
- S/X-Band Radars
- L-Band Sat Phones and Datalinks

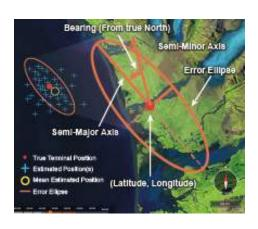
Vessel radio frequency emissions Amber™ captures are below in yellow








Detection and geolocation of Sat Phones, Vessel radars and AIS signals



Detection and Geolocation of S/X-Band Vessel Radars

- Detection and geolocation of commercial maritime radars
- The radar pulse data allows classification and identification of ships
- Electronic Support
 Measures (ESM)/Specific
 Emitter Identification (SEI)
 fingerprinting



L-Band/Sat Phone SIGINT

- Detection and geolocation of ISatPhone, Iridium and Thuraya Sat Phones and associated datalinks.
- Complement to government Sat Phone user databases
- Random Access Channel (RACH) data captured including IMSI & IMEI's
- Sat Phone conversation content with third-party software



Automatic Identification Systems (AIS)

- Detection and geolocation of AIS
- AIS reports are captured at the same time as the radar pulse data which allows for correlation





Correlated Sat Phones and datalinks, Vessel Radars and AIS

By correlating AIS, S/X Band Radars and L-Band Sat Phones, and datalinks, AMBER™ is able to provide enhanced Maritime Domain Awareness assisting Governmental Defence, Security and Law Enforcement Agencies with:

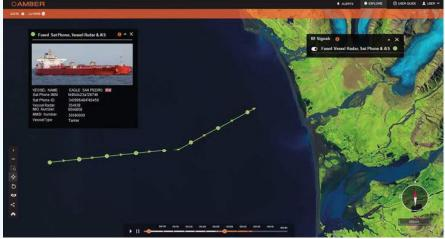
- Maritime Security
- Customs & Border
 Protection
- Homeland Security
- Battlespace Awareness

And combatting:

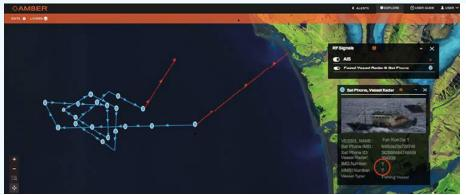
- Illegal Fishing
- Smuggling & Trafficking
- Piracy
- Terrorism & Insurgency

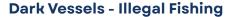


Ship-To-Ship Transfers



Correlated Vessel Radars, Sat Phones And Ais











Amber™ Constellation and Data Flow

Full AMBER™ Constellation consists of twenty four CubeSats in six orbital planes.

Amber™ CubeSats are "always on" and even one satellite is always picking up 2+% of the Earth's surface on a continuous basis.



Revisit times and latency:

- AMBER 1 provides a minimum 4 to 7 revisits to every location on the planet 24 hours
- Adding AMBER 2 and 3 provides revisit times of up to 11/2 to 2 hours
- The Full AMBER™ Constellation (twenty four satellites) provides revisit times and latencies in Near Real-Time (NRT)



Amber™ Data Flow





GPS & GNSS Spoofing / AmberPersistent™

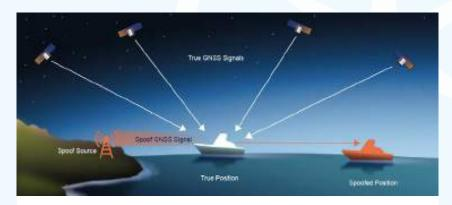
To combat Global Positioning System (GPS) & Global Navigation Satellite System (GNSS) Spoofing, AMBER™ detects spurious signals and geolocates them.

AmberPersistent™ provides 24/7/365 coastal maritime domain awareness data to be combined with Amber™ space-based data:

- AIS
- S/X-Band Radars
- · L-Band Sat Phones and Datalinks



Height vs detection radius



GNSS & GPS Spoofing



Amber™ Spoofing Detection And Geolocation



AmberPersistent™ 24/7/365





Amber™ timeline Launch of AmberAnalytics IUK Grant Funding of Amber-1 Amber Processing Centre (APC) 2018 2022 2026 2020 2024 Near Real Time Launch of Amber-2 Award of IUK Amber Processing Data – 24 Amber to Amber-6 – IOD-3 Program Centre Operational CubeSats for Amber-1 Worldwide Coverage







Amber™ Space-Based Maritime Domain Intelligence Solutions You Can Trust

Horizon Technologies is the world leader in airborne satellite phone monitoring systems for Intelligence, Surveillance, and Reconnaissance (ISR) applications, equipping governments worldwide by enhancing their Signals Intelligence (SIGINT) capabilities. They are the Original Equipment Manufacturer (OEM) for the FlyingFish™ system which is in operation on numerous ISR aircraft worldwide, including NATO and FRONTEX. In 2021, Horizon Technologies, as part of a Public/Private partnership with the UK Government, will be launching the first of their AMBER™ commercial SIGINT CubeSats to provide customers with an enhanced Maritime Intelligence Data Service.

UK Office:

Horizon Technologies

400 Thames Valley Park Drive, Suite 102
Reading RG6 1PT, United Kingdom
frederic.urban@horizontechnologies.com
+44-2036-089996

USA Office:

Horizon Technologies

1101 Connecticut Avenue, NW, Suite 450 Washington, DC 20036 frederic.urban@horizontechnologies.com +1 (202) 792-7988



